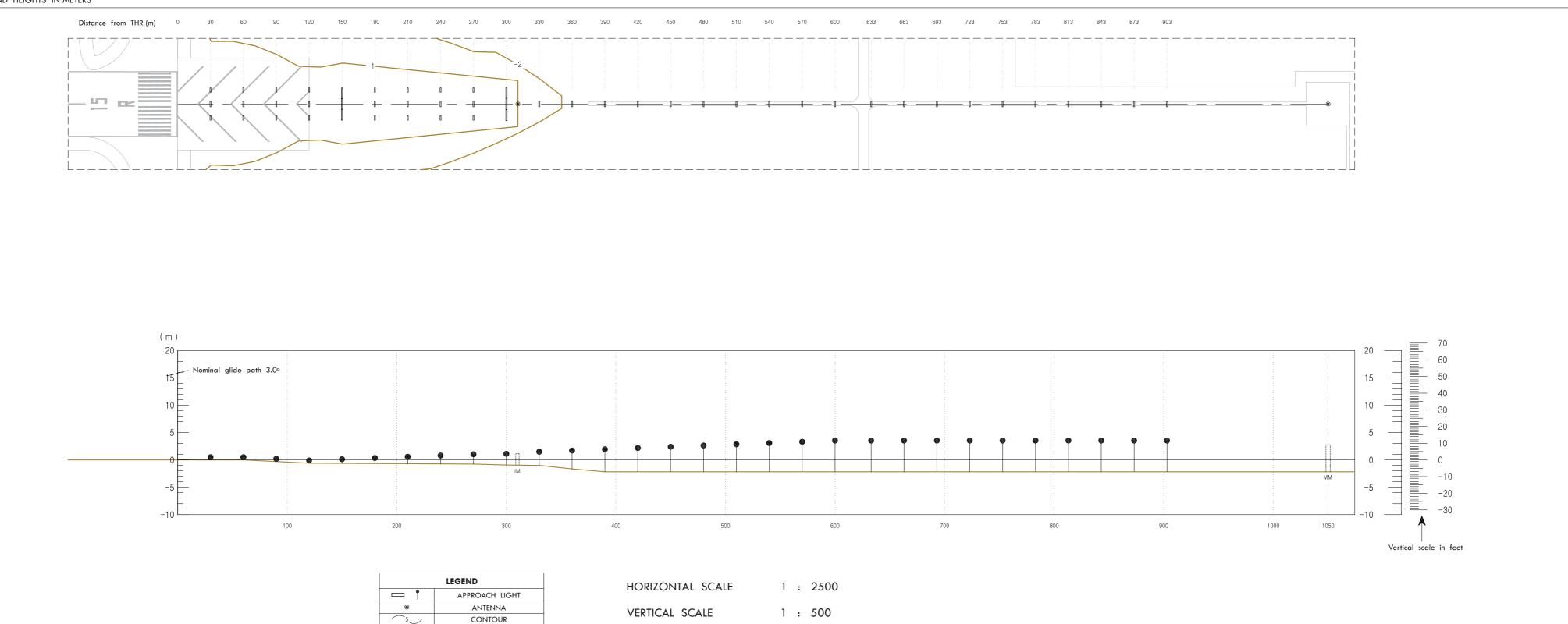
PRECISION APPROACH TERRAIN CHART - ICAO SEOUL/Incheon Intl RWY 15R

DISTANCE AND HEIGHTS IN METERS



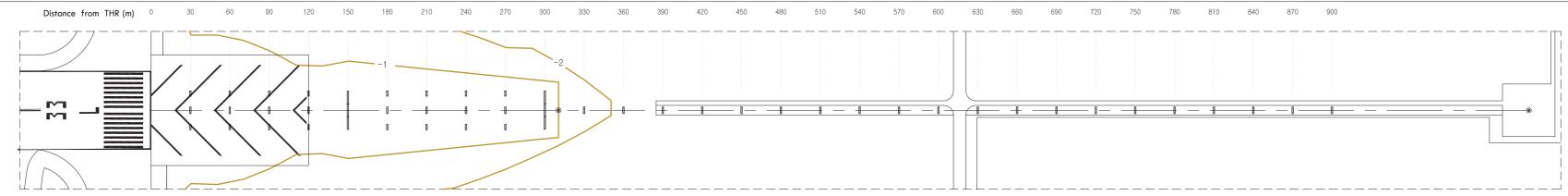
CONTOURS AND HEIGHTS ARE RELATED TO ELEVATION OF RWY THR

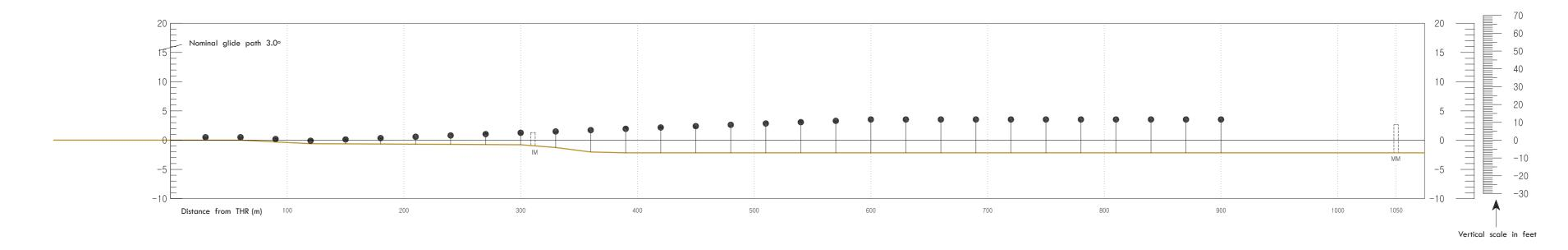
CENTRE LINE PROFILE

DEVIATION AT LEAST ±3 m FROM CENTRE LINE PROFILE

PRECISION APPROACH TERRAIN
CHART - ICAO
DISTANCE AND HEIGHTS IN METERS

SEOUL/Incheon Inti
RWY 33L





APPROACH LIGHT

ANTENNA

CONTOUR

CENTRE LINE PROFILE

DEVIATION AT LEAST ±3 m
FROM CENTRE LINE PROFILE

LEGEND

HORIZONTAL SCALE 1 : 2500

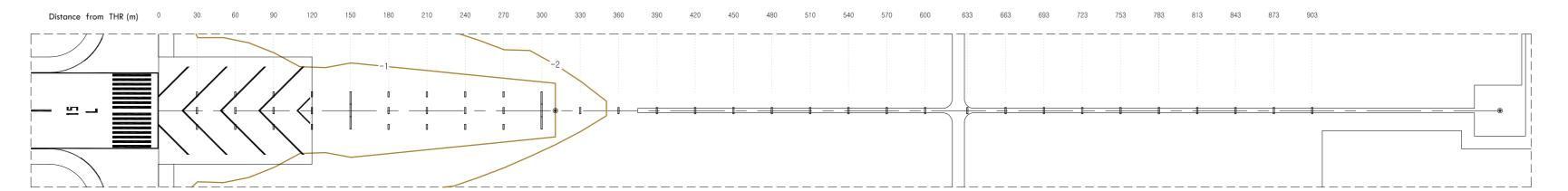
VERTICAL SCALE 1 : 500

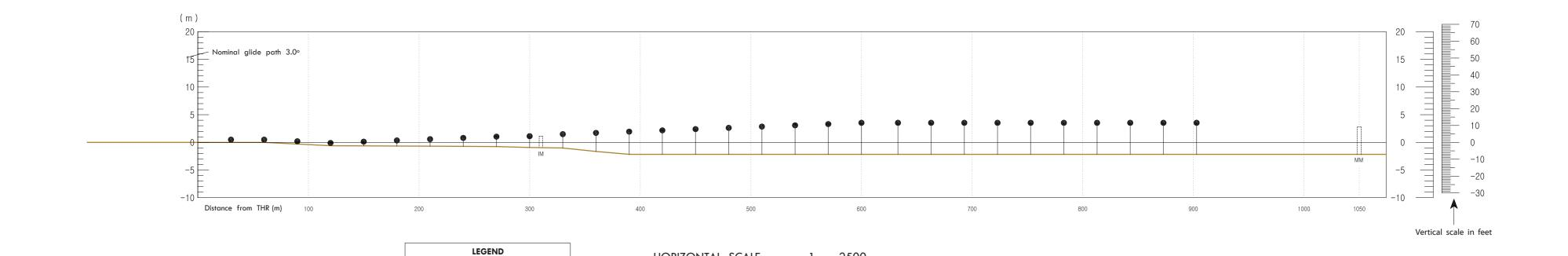
CONTOURS AND HEIGHTS ARE RELATED TO ELEVATION OF RWY THR

PRECISION APPROACH TERRAIN
CHART - ICAO

SEOUL/Incheon Intl RWY 15L

DISTANCE AND HEIGHTS IN METERS





1 : 2500

1 : 500

CONTOURS AND HEIGHTS ARE RELATED TO ELEVATION OF RWY THR

HORIZONTAL SCALE

VERTICAL SCALE

Change: Page control.

OFFICE OF CIVIL AVIATION

AIRAC AIP AMDT 5/21B Effective : 1600UTC 16 JUN 2021

APPROACH LIGHT

CONTOUR

CENTRE LINE PROFILE

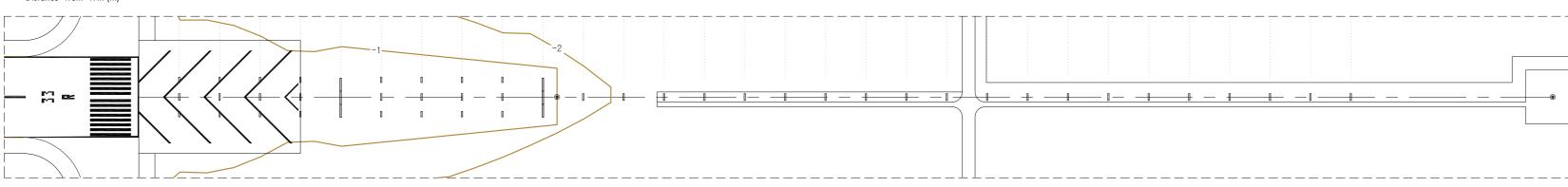
DEVIATION AT LEAST ±3 m FROM CENTRE LINE PROFILE

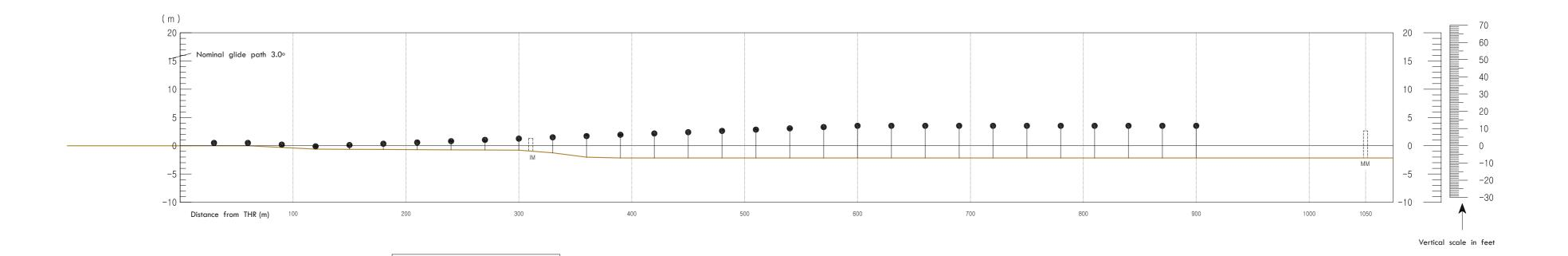
CHART - ICAO

DISTANCE AND HEIGHTS IN METERS

Distance from THR (m) 0 30 60 90 120 150 180 210 240 270 300 330 360 390 420 450 480 510 540 570 600 630 660 690 720 750 780 810 840 870 900

RWY 33R





1 : 2500

1 : 500

CONTOURS AND HEIGHTS ARE RELATED TO ELEVATION OF RWY THR

HORIZONTAL SCALE

VERTICAL SCALE

Change : Page control.

OFFICE OF CIVIL AVIATION

AIRAC AIP AMDT 5/21B Effective : 1600UTC 16 JUN 2021

**LEGEND** 

APPROACH LIGHT

CONTOUR

CENTRE LINE PROFILE


DEVIATION AT LEAST ±3 m FROM CENTRE LINE PROFILE A I P
Republic of Korea

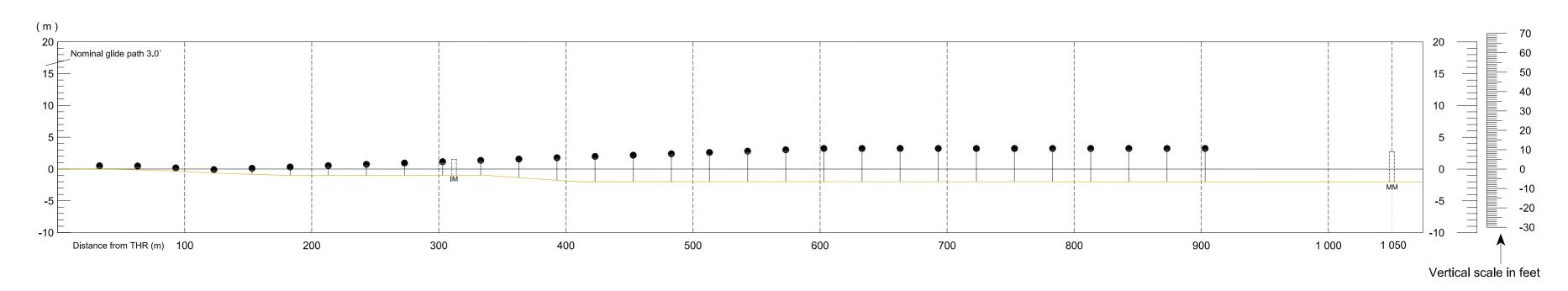
RKSI AD CHART 2 - 23
8 APR 2021

PRECISION APPROACH TERRAIN CHART - ICAO

SEOUL/Incheon Intl RWY 16L

DISTANCE AND HEIGHTS IN METERS





LEGEND

APPROACH LIGHT

ANTENNA

CONTOUR

CENTRE LINE PROFILE

DEVIATION AT LEAST ± 3 m

FROM CENTRE LINE PROFILE

HORIZONTAL SCALE 1:2500

VERTICAL SCALE 1:500

CONTOURS AND HEIGHTS ARE RELATED TO ELEVATION OF RWY THR

Change: Information of RWY designation(16L).

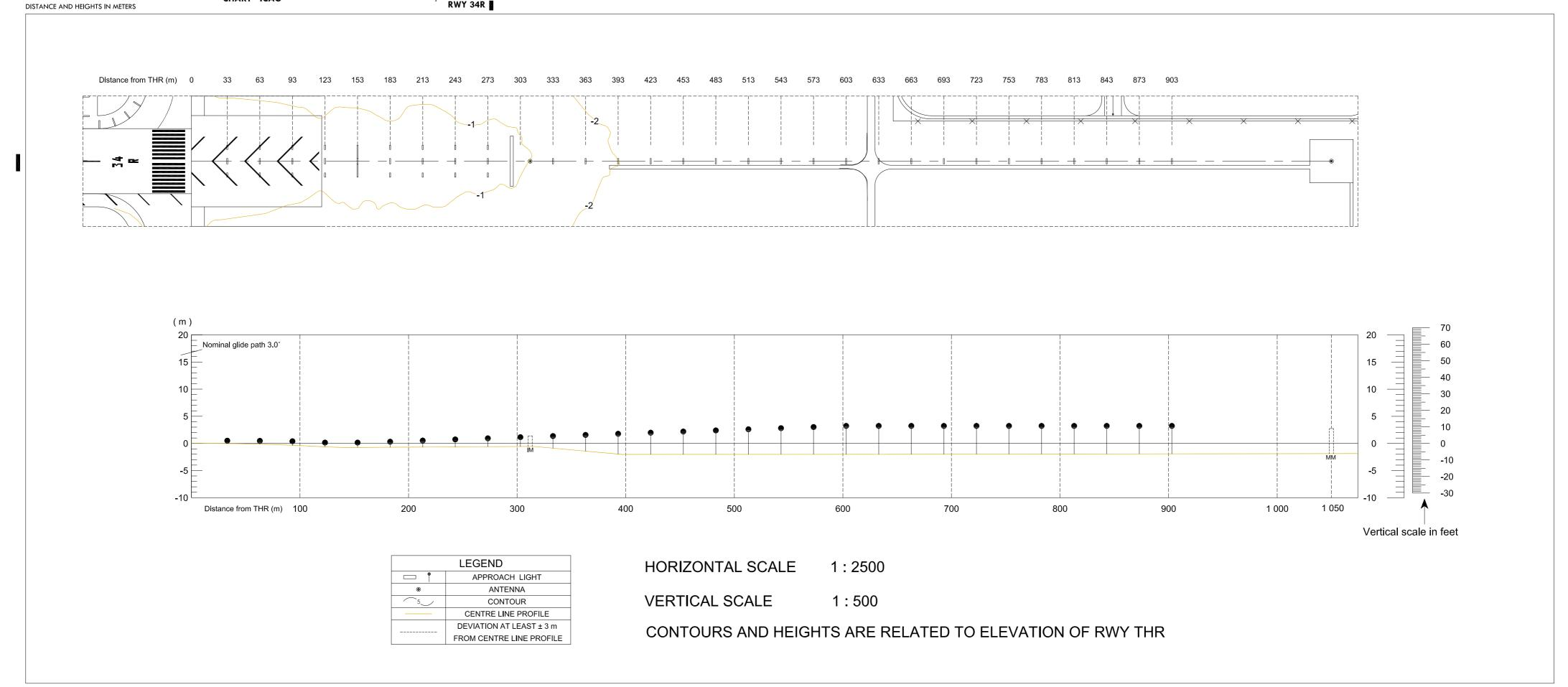
OFFICE OF CIVIL AVIATION

A I P
Republic of Korea

RKSI AD CHART 2 - 24
8 APR 2021

PRECISION APPROACH TERRAIN
CHART - ICAO

SEOUL/Incheon Intl RWY 34R

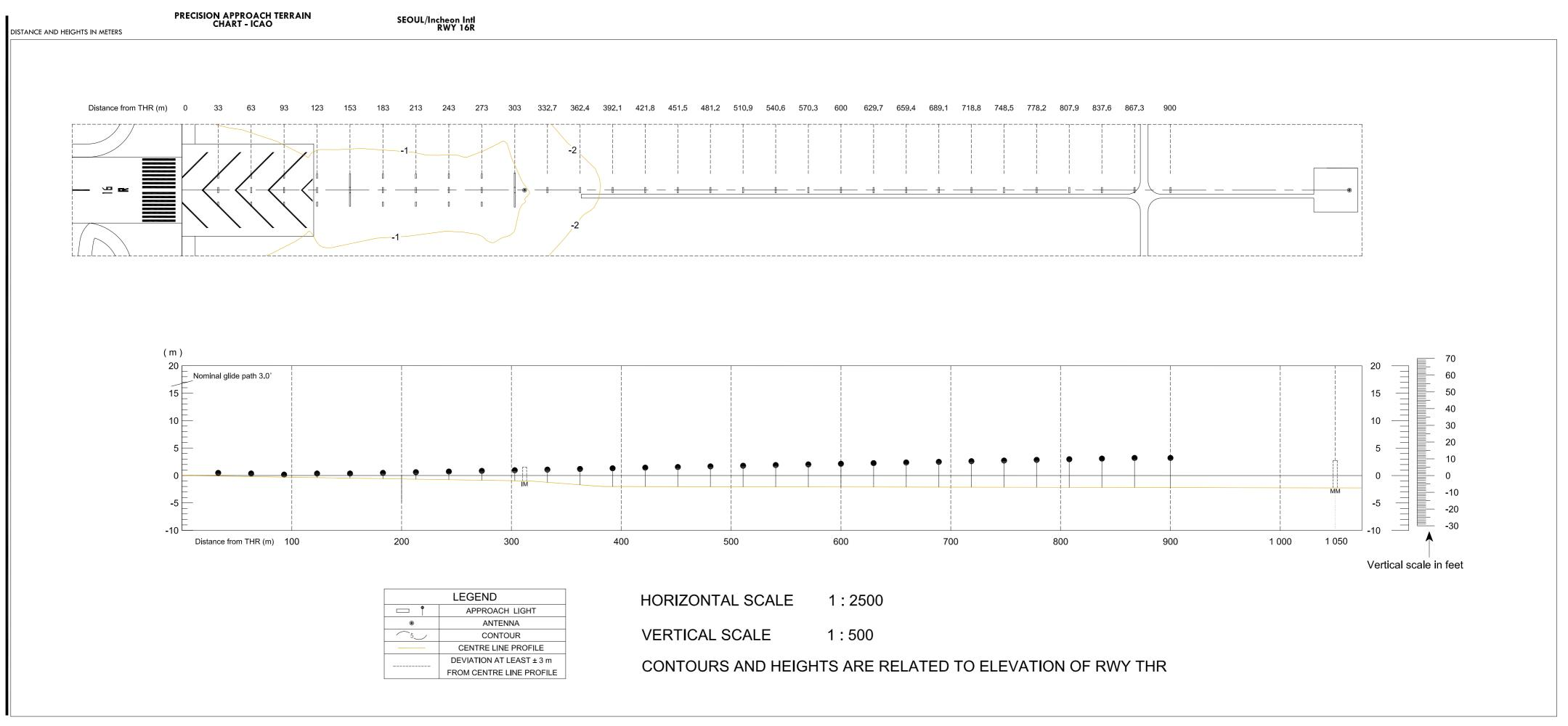


Change: Information of RWY designation(34R).

OFFICE OF CIVIL AVIATION

A I P
Republic of Korea

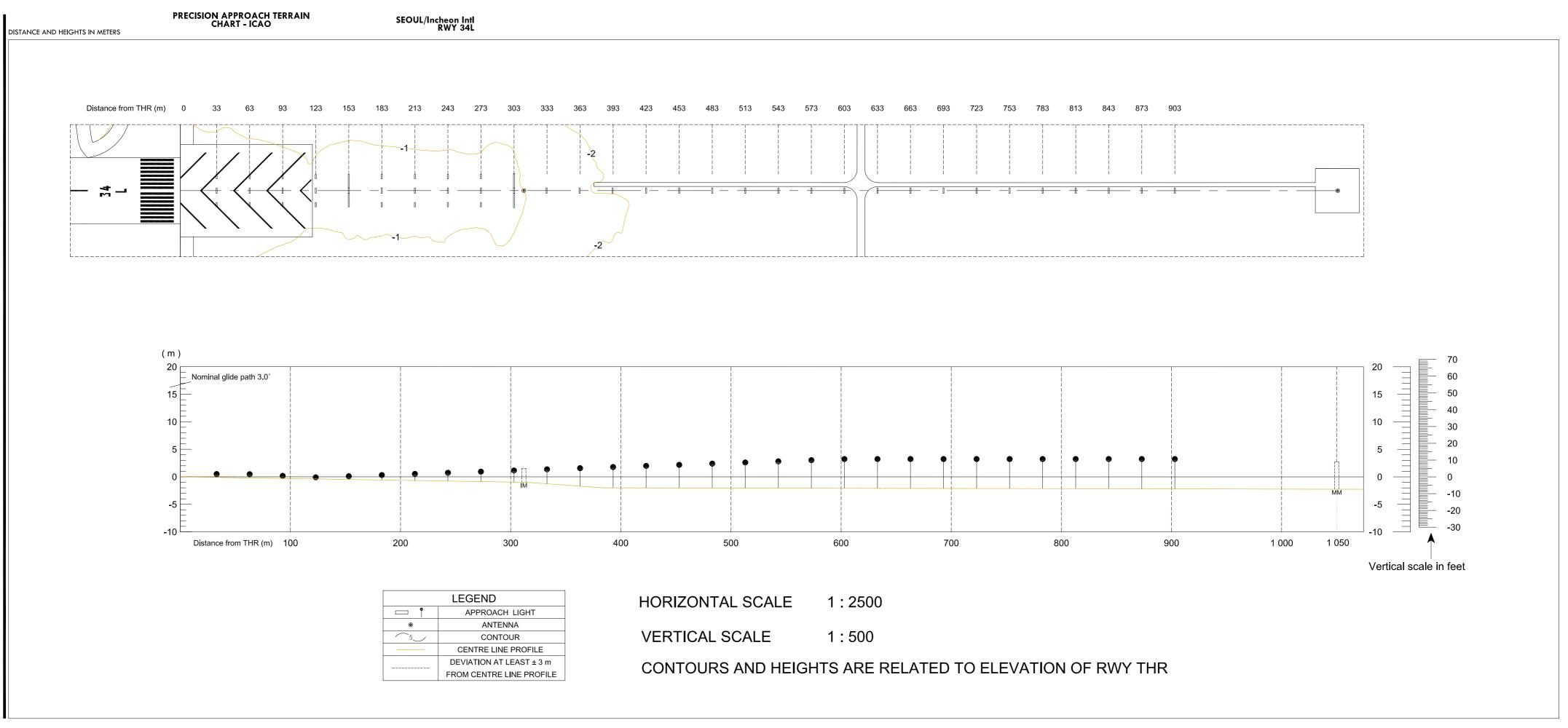
RKSI AD CHART 2 - 25
8 APR 2021



OFFICE OF CIVIL AVIATION

A I P
Republic of Korea

RKSI AD CHART 2 - 26
8 APR 2021



OFFICE OF CIVIL AVIATION